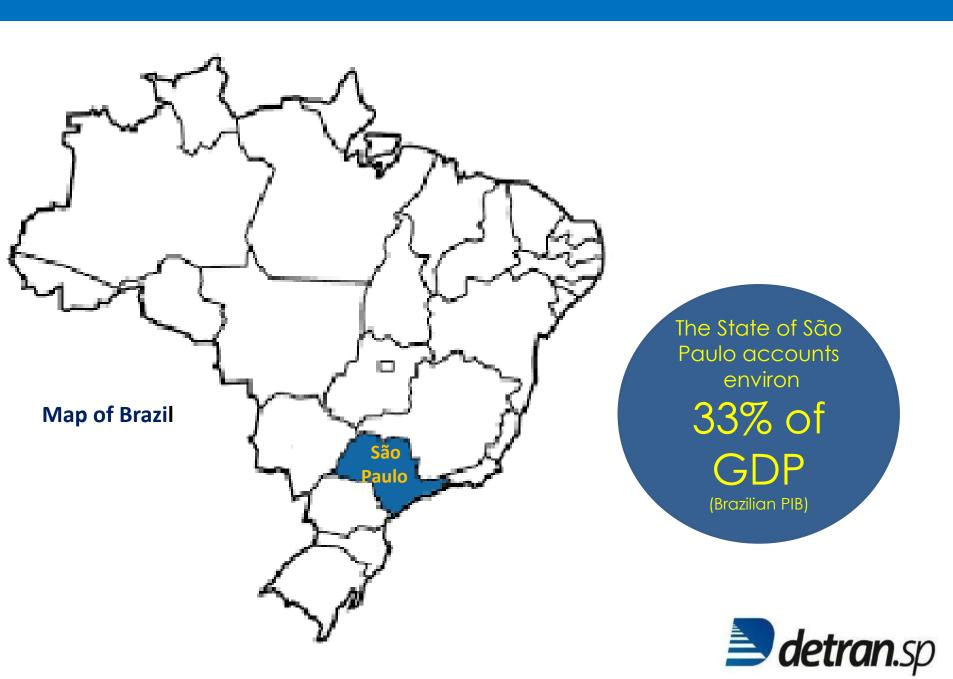


STATE TRANSIT DEPARTMENT SÃO PAULO, BRAZIL

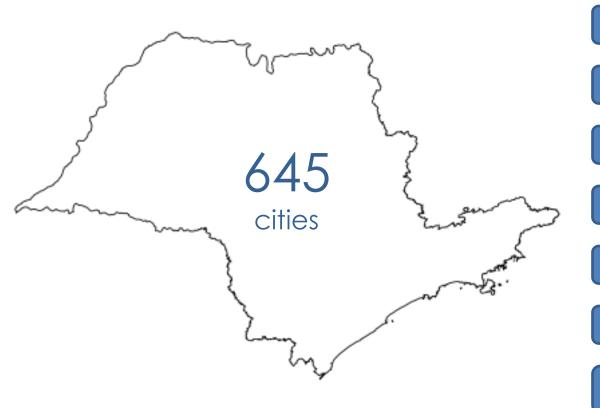








State of São Paulo



Area: 249,209 km²

Density: 177.4 inhab/km²

Streets: 32,000 km

Highways: 6,000 km

Airports: 31

Railways: 5,100 km

Train and subway lines: 326 km















Registered users

10.5 million



25 millions

documents emitted by DETRAN-SP in 2016









Qualification of transit instructors
3,500
schools







Innovation with the use of driving simulators since

2015



Control of the biggest national vehicle fleet

28 million

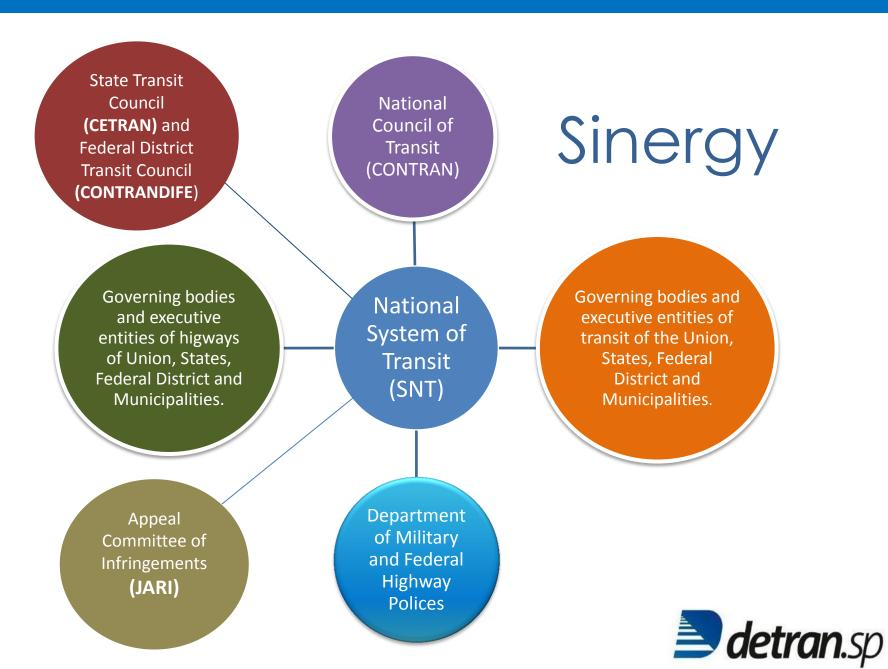












Investments

- Road infrastructure7,3 billion USD/year
- Education and services for transit221 million USD/year



Our mission

Prepare good
drivers

Authorize the free circulation of legalized vehicle

Conduct regulatory oversight and expand policies for road safety...



...preserve lifes.

Thank you!

CEO Maxwell Vieira State Transit Department of São Paulo mbvieira@sp.gov.br

